

BRIEFING BOOK









U.S. Coast Guard Station

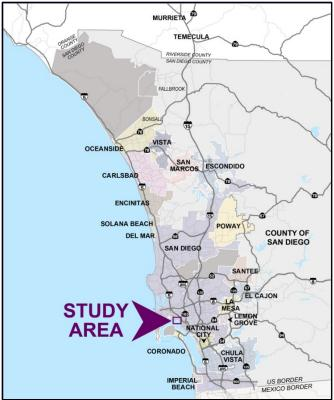
Base Overview

The Coast Guard is charged with maritime safety, security, and environmental stewardship in U.S. ports and inland waterways, along the coasts and on the high seas. It faces many emerging challenges such as drug interdiction, human trafficking, undocumented migrant control, fisheries monitoring, oil spill prevention, and maritime traffic control.

Although the Coast Guard is one of the five armed forces of the United States, it is not part of the Department of Defense, but rather under the Department of Homeland Security. The Coast Guard is the only U.S. Armed Force, by law and policy, authorized to conduct law enforcement operations. 1 Locally, their operations focus on preventing and responding to enduring and emerging threats across the vast Pacific Region. The service employs roughly 800 personnel in the San Diego region, including active duty, civilians, and armed forces reserves.2

The U.S. Coast Guard Station in the City of San Diego is located along the San Diego Bay, adjacent to Harbor Drive and the San Diego International Airport. The facility is adjacent to the Centre City (Downtown) community, the Port of San Diego and San Diego Airport Authority jurisdictions (Figure 1).

Figure 1. U.S. Coast Guard Station San Diego location in the region



Existing Connectivity

Freeway / Roadway Network

Interstate 5 (I-5) is a major north-south corridor and Interstate 8 (I-8) is a major east-west corridor for driving, carpooling, vanpooling and using transit to access the U.S. Coast Guard Station (Figure 2). There are several Park & Ride lots along I-5 and I-8 where commuters can meet to carpool, vanpool, or access transit services (Appendix A).

I-5 and I-8 do not provide direct access to the facility; however, these corridors connect to major roads that provide access such as Pacific Highway, Laurel Street, and Harbor Drive.

Transit

The Green Line Trolley stops at Middletown Trolley Station, which is approximately one mile away from the U.S. Coast Guard Station (Figure 2). MTS Routes 923 and 992 also provide access to the U.S. Coast Guard Station via stops along North Harbor Drive. These routes connect areas of the City of San Diego such as Point Loma, Downtown San Diego, and the San Diego International Airport to the U.S. Coast Guard Station.



BRIEFING BOOK









Active Transportation

There is a Class I, multi-use bike path along the south side of North Harbor Drive that pedestrians and cyclists can use to access the U.S. Coast Guard Station in either direction. North Harbor Drive also has bike lanes along portions of the south side of the street for people biking eastbound. This major access road to the San Diego International Airport has a posted speed limit of 45 mph and experiences significant vehicular traffic. Connecting streets from the Uptown and Downtown communities to the east, and from Point Loma to the west, have a mixture of Class II (bike lanes) and Class III (sharrows) bike facilities. There are no westbound bike facilities on the portions of Laurel Street and North Harbor Drive which connect to the U.S. Coast Guard Station.

Mobility Programs

SANDAG's transportation demand management program, iCommute, works closely with the U.S. Coast Guard to encourage alternative commute options. These commute options

Figure 2. U.S. Coast Guard Station existing connectivity CITY OF SAN DIEGO MARINE CORPS RECRUIT DEPOT NAVAL MEDICAL US COAST GUARD **STATION** SAN DIEGO BAY BROADWAY **NAVAL AIR STATION** LEGEND Trolley/SPRINTER Class III & Othe Freeways COASTER/AMTRAK/ Military Boundaries

Freight Rail

include carpool, vanpool, bike, transit, telework and shared mobility. The SANDAG Vanpool Program subsidy and the Transportation Benefit Program allows vanpool and transit users to commute for little to no cost; iCommute continues to encourage more federal employees to take advantage of these programs. iCommute tools link carpool partnerships, and most recently, have started promoting Waze Carpool as an additional on-demand mobility option.

There are currently no bikeshare or scootershare program partnerships with the U.S. Coast Guard Station; however, several of these micromobility services are present in the City of San Diego communities adjacent to the U.S. Coast Guard Station. The facility is also participating in the Waze Carpool Pilot and allows Transportation Network Companies (TNCs) like Uber and Lyft to serve riders on base.

Circuit, formerly known as Free Ride Everywhere Downtown (FRED), provides a fleet of NEVs to facilitate connections within the Downtown parking district. The service boundary includes North Harbor Drive adjacent to the U.S. Coast Guard Station and extends into Downtown San Diego, providing connections to destinations in Downtown, East Village, and Little Italy.

he U.S. Coast Guard Station has limited on-site parking. Coast Guard leadership promotes alternative modes of transportation such as carpooling, telecommuting, and biking in order to reduce parking demand. The active use of these modes is further incentivized by the Coast Guard's partnership with the SANDAG iCommute program.

A mobility report card identifying programs and complementing infrastructure projects that support access to the U.S. Coast Guard Station has been developed (Appendix B). Some programs have policy restrictions or contractual agreements to allow services in a military installation or City; those programs are outlined under the respective jurisdictions in the mobility report card.













Military Personnel Commuting Patterns

While the Coast Guard's 800 active duty personnel and their roughly 2,000 dependents represent a relatively small presence in comparison to nearby facilities like Naval Base San Diego and Naval Base Point Loma, the facility is expected to double its workforce over the next 20 years.²

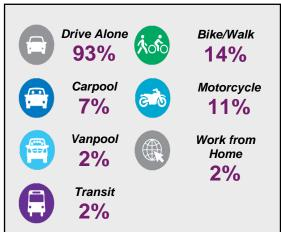
Due to a lack of on-base housing, Coast Guard personnel commute from military housing communities throughout the region including Temecula, Alpine, and Chula Vista. Military personnel mostly commute from City of San Diego communities (Table 1). Junior personnel are more commonly housed in the closer communities of Point Loma and Pacific Beach. In 2017, 85% of Coast Guard personnel commuted by driving alone to work (Figure 3).3 In order to reduce parking demand, Coast Guard leadership is working closely with iCommute to promote alternative commutes for personnel. These efforts are evident by iCommute representation at all-handson-deck meetings, telework friendly agreements, and a growing carpool program.⁴

Table 1. Commute origin of U.S. Coast Guard Station

Commute Origin	Percent of Commuters		
City of San Diego	56%		
South San Diego County	15%		
East San Diego County	13%		
North San Diego County	6%		
Riverside County	6%		
Other	2%		
Total Responses	142		

Source: iCommute Survey Results, January 2017 Notes: *Other includes other California Counties with less than 1%, out of state, and international zip codes.

Figure 3. Commute mode to U.S. Coast Guard Station



Source: iCommute Survey Results, January 2017





BRIEFING BOOK

Figure 4. U.S. Coast Guard Station gate vicinity map









Gate Access

The U.S. Coast Guard Station has one access gate located on the north side of the base along Harbor Drive (Figure 4). The gate has one inbound and one outbound lane to provide access for vehicles, pedestrians, and people biking. There are no transit services that enter this gate, however, MTS routes 992 and 923 stop outside the gate along Harbor Drive.

Upon entering the gate, military personnel and visitors can directly access several parking lots, training facilities, offices, a flight platform, and a pier. When exiting the gate, people enter the City of San Diego where there are residential and existing / planned smart growth opportunity areas.

The gate experiences congestion in the peak morning commute hours along Harbor Drive and Laurel Street (Appendix C). During afternoon peak commute hours, there is congestion leaving the facility that gueues along Harbor Drive. There is also heavy congestion on the southbound lanes of I-5.

MARINE CORPS COAST GUARD SAN DIEGO BAY LEGEND Military Gates Trolley/SPRINTER Bus Stops Class I, II, & IV Bike Facilities Transit Centers
Trolley Stations Jurisdiction Boundaries Housing Land Uses

Goods Movement

I-5, Harbor Drive, and Pacific Highway serve as major freight and goods movement corridors for the U.S. Coast Guard Station and the region. Goods transported to and from the U.S. Coast Guard Station use these corridors.

Due to the high traffic volumes, I-5, Pacific Highway, Harbor Drive, and additional surrounding roads such as Laurel Street experience significant traffic congestion and several intersections operate at a low level of service, especially during peak periods. This congestion delays commuter access to the U.S. Coast Guard Station and slows trucks trying to access I-5 and the San Diego International Airport.



BRIEFING BOOK









Summary of Challenges for U.S. Coast Guard

Traffic and Regional Connectivity

- Congestion along Harbor Drive associated with the San Diego International Airport and its planned expansion affects access to U.S. Coast Guard Station and delays freight movement through the corridor
- Noise and air quality due to traffic volume along Harbor Drive
- Roadway capacity at specific locations during peak commute periods

Mobility

- Significant gaps in the bicycle network connecting to the facility
- Poor bike and pedestrian environment along major access roads
- Limited parking on base
- Limited on-street parking

Other

- Lack of on-base housing
- Lack of easily accessible and nearby housing
- Limited resources (space, parking, commute options) to accommodate existing and future growth
- Limited ROW for improvements
- Multiple stakeholders and agencies share the Harbor Drive corridor and have invested interests for the proposed and planned projects



= BRIEFING BOOK









Relevant Programs and Projects for U.S. Coast Guard

Existing Planned Projects & Programs Relevant to United States Coast Guard Station						
Facility Project Extents		Improvement Type	Subcategory	Project Improvement	Source	
Nimitz Bridge	Along Nimitz Bridge Active Pedestrian Pedestrian New ADA ramps, new light poles on the bridge, remove existing chain link gates, rehabilitate guardrails		City of San Diego Capital Improvement Program (CIP GIS Shapefile) (2017)			
Harbor Drive	Harbor Dr (Downtown to Ocean Beach)	Active	Bicycle	Bicycle Facilities	SANDAG Regional Plan (2015)	
Nimitz Blvd, Mission Bay Dr, Quivira Rd	Ocean Beach to Mission Bay	Active	Bicycle	Bicycle Facilities	SANDAG Regional Plan (2015)	
Pacific Highway	Pac Hwy (Laurel St to Santa Fe Depot)	Active	Bicycle	Coastal Rail Trail San Diego	SANDAG Regional Plan (2015)	
Pacific Highway	Pac Hwy (W Washington St to Laurel St)	ington Active Bicycle Coastal Rail Trail San Dieg		Coastal Rail Trail San Diego	SANDAG Regional Plan (2015)	
I-5	I-15 to I-8	Freeway	Add Operational Lanes to 8 Freeway Lanes		SANDAG Regional Plan (2015)	
Route 510	Mira Mesa to Border	l Transit		Blue Line Rail Grade Separation	SANDAG Regional Plan (2015)	
Route 530	Green Line Transit Trolley Green Line Frequency Enhancements		SANDAG Regional Plan (2015)			
Route 398	Oceanside Transit Center to Downtown San Diego	Transit	Coaster	Double tracking (20-minute peak frequencies and 120-minute off-peak frequencies)	SANDAG Regional Plan (2015)	
Route 398	Oceanside Transit Center to Downtown San Diego	Transit	Coaster	Double tracking (20-minute off-peak frequencies, grade separations at Leucadia Blvd, stations/platforms at Convention Center/ Gaslamp Quarter and Del Mar Fairgrounds, and extension to Camp Pendleton)	SANDAG Regional Plan (2015)	



= BRIEFING BOOK









Existing Planned Projects & Programs Relevant to United States Coast Guard Station					
Facility	Project Extents	Improvement Type	Subcategory	Project Improvement	Source
Route 398	Oceanside Transit Center to Downtown San Diego	Sit Center owntown in Diego Transit Coaster Coaster double tracking; includes Del Mar Tunnel) plus 2 grade separations) Phase I - Blue Line Frequency Enhancements and rail grade separations at 28th St, 32nd St, E St, H St, Palomar St, and Blue/Orange Track Connection at 12th/Imperial t Loma to rny Mesa Old Town, da Vista Transit Rapid Connection from Point Loma to Kearny Mesa via Old Town, Linda Vista Route 640A: I-5 - San Ysidro to Old Town Transit Center via City College; 640B: I-5 Iris		SANDAG Regional Plan (2015)	
Route 510	Palomar St to 12th & Imperial			SANDAG Regional Plan (2015)	
Route 28	Point Loma to Kearny Mesa via Old Town, Linda Vista			SANDAG Regional Plan (2015)	
Routes 640A/640B	San Ysidro to Palomar			Ysidro to Old Town Transit Center via City College; 640B: I-5 Iris Trolley/Palomar to Kearny Mesa via Chula Vista, National City and City	SANDAG Regional Plan (2015)
Route 510	Taylor St & Ash St	Transit	Trolley	Phase II - Blue Line rail grade separations at Tayler St and Ash St	SANDAG Regional Plan (2015)
Route 510	University City to Downtown San Diego	Transit	Trolley	Blue line extension to University City providing public transportation in coastal San Diego County. Increased frequencies and front door access to Naval Base San Diego at 32nd St	SANDAG Regional Plan (2015)
Route 561 UTC to COASTER Connection		Transit	Trolley	UTC COASTER Connection (extension of Route 510)	SANDAG Regional Plan (2015)
Route 540	UTC to San Ysidro via downtown	Transit	Trolley	Blue Line Express – UTC to San Ysidro via downtown	SANDAG Regional Plan (2015)

C= Conventional Highway

ML = Managed Lanes F= Freeway T = Toll Road

R = Reversible Lanes OPS = Operational Improvements

SANDAG | MMAS Briefing Book

Coast Guard Profile





= BRIEFING BOOK









References

Appendices

Appendix A. iCommute Park & Ride Map

Appendix B. Coast Guard Mobility Report Card

Appendix C. Google Traffic Maps

¹ United States Coast Guard Pacific Area Strategic Intent (FY 2015-2019) https://www.pacificarea.uscq.mil

² Interview with Coast Guard Leadership CDR Michael Frawly 2/2/18

³ iCommute Survey with Coast Guard (2017)

⁴ Interview with Coast Guard Leadership CDR Michael Frawly 2/2/18





BRIEFING BOOK











iCommute Park & Ride Map

southern riverside

Riverside County Park & Ride lots are maintained by the Riverside County Transportation Commission (RCTC), unless otherwise noted. For more information visit IE511.org

(Full San Diego region Park & Ride map on reverse)

(i uii J	an Diego region rank & Nide ma	ap on revers	C)
	LOCATION	TRANSIT	PARKIN SPACES
	TEMECULA		
A	United Methodist Church 42690 Margarita Rd		71
В	Orchard Christian Fellowship 42101 Moraga Rd		105
G	Rancho Community Church**** 31300 Rancho Community Way		100
D	Winchester* 41327 Winchester Rd		87
(3)	Promenade Mall** 40820 Winchester Rd	•	75
	SAN JACINTO		
F	Mt. San Jacinto College*** 1499 N State St	•	27
	PERRIS		
G	Downtown Perris Station C St and 4 th St	•	24
H	South Perris Station 1304 Case Road		74
	MENIFEE		
0	The View Church 27755 Bradley Rd	•	38
	LAKE ELSINORE		
•	Grand 15887 Grand Ave		79
K	Dexter* 18600 Dexter Ave		50
L	Outlet Center 17600 Collier Ave	•	186
M	Shepherd of Life 30400 Grand Ave		50
	MURRIETA		
N	Promise Lutheran Church 25664 Madison Ave		46

* Not an RCTC lot.

** Not an RCTC lot; permit required. Call (951) 296-1121.

*** Permit required. Call (951) 787-7141.

**** Not an RCTC lot. No overnight parking.

vanpool



A vanpool brings five or more people together to share the costs of getting to work in a van or SUV. It's like a carpool, only bigger! Vanpool participants generally pay less than \$100 per month to get to work, and multiple vehicle options are available. Visit RedesignYourCommute.com to learn more.



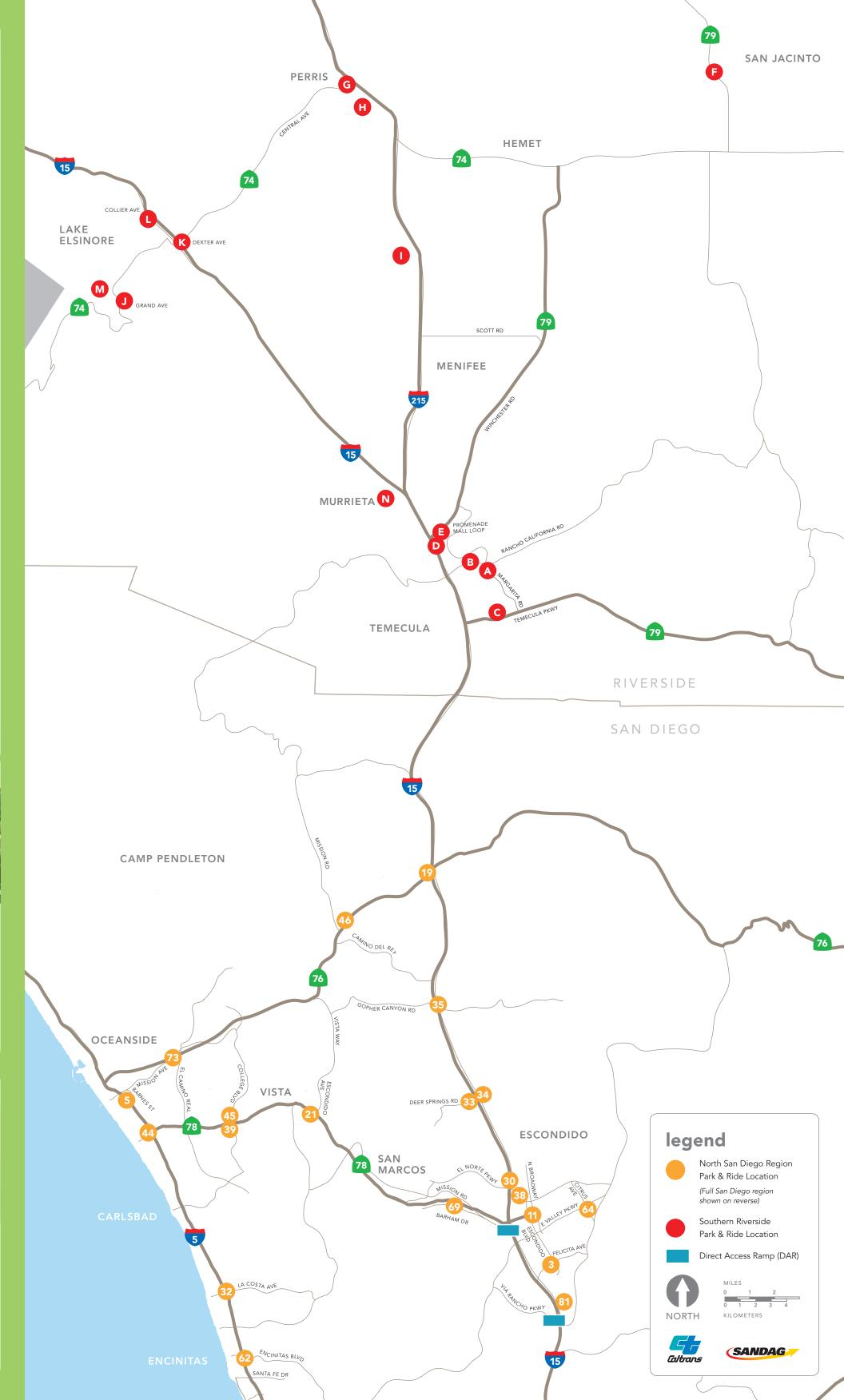


guaranteed ride home



With Guaranteed Ride Home (GRH), commuters who carpool, vanpool, take transit, walk, or bike to work in San Diego County have a built-in safety net. In case of emergency or unscheduled overtime, the GRH program will get you home for free. To find out more, visit 511sd.com/iCommute.









Park & Ride

Park & Ride lots are free, conveniently located throughout the region, and offer a great place to meet carpool or vanpool partners. This map provides a locator tool for approximately 90 Park & Ride lots in the San Diego region and in southern Riverside County. The map also has information about each lot's features, including the number of parking spaces, bike lockers, and transit connections. Leave your solo commute behind and find an alternative way to get to work and to many other destinations around San Diego County.

iCommute

More information about Park & Ride lots is available through the San Diego Association of Governments (SANDAG) iCommute program. iCommute assists commuters by providing carpool and ridematching services, a subsidized vanpool program, transit solutions, the Guaranteed Ride Home program, regional support for biking, and bike and pedestrian safety program support for schools. Visit 511sd.com/iCommute or call 511 and say "iCommute" for more information.

511

511 is a free phone and web service that consolidates the San Diego region's transportation information into a one-stop resource. 511 provides current information on: traffic conditions, incidents, and driving times; schedule, route, and fare information for San Diego public transportation services; commuter services; and biking information. The 511 service is available 24 hours a day, seven days a week at 511sd.com, by calling 511, or by downloading the 511 San Diego mobile app, available for iOS and Android.





Last modified: May 2016





san diego regional

park & ride map





san diego region park & ride lots

1	SR 94 at Sweetwater Springs Blvd	•		45
2	SR 67 at Riverford Rd & Woodside Ave	•		30
3	Felicita Ave at Escondido Blvd	•		30
4	Carmel Mountain Rd at Freeport Rd		•	102
5	Maxson St at Barnes St	•		43
6	I-15 at Mira Mesa Blvd	•		176
7	I-5 at Carmel Valley Rd & Sorrento Valley Rd		•	50
8	Lemon Grove Ave at High St			43
9	I-805 at Sweetwater Rd			135
10	SR 67 at Mapleview St	•		45
11	SR 78 at Broadway	•		85
12	Lemon Grove Ave at Lincoln St			23
16	Poway Rd at Sabre Springs Pkwy	•	•	103
17	I-8 at Taylor St			25
19	I-15 at SR 76	•		163
20	I-805 at Governor Dr			84
21	SR 78 at Sunset Dr & Seaview Pl			15
22	I-8 at Murray Dr			65
24	I-805 at Mira Mesa Blvd & Vista Sorrento Pkwy			53

SR 54 at Washington Ave Carmel Mountain Rd at Rancho Carmel Dr SR 94 at Potrero Post Office 29 I-8 at Japatul Valley Rd I-15 at El Norte Pkwy 32 I-5 at La Costa Ave 33 I-15 at Deer Springs Rd I-15 at Mountain Meadow Rd I-15 at Gopher Canyon Rd SR 94 at Avocado Blvd 7 Oakes Rd at El Norte Pkwy* SR 78 at College Blvd (South) SR 54 at Jamacha Blvd I-8 at Los Coches Rd

125

10

25

115

28

41

111

50

22

106

130

32

50

23

29

20

17

27

35

20

43 I-5 at Gilman Dr 44 I-5 at SR 78 & Moreno St 45 SR 78 at College Blvd (North) 46 SR 76 at Sweetgrass Ln* I-5 at Birmingham Dr Twin Peaks Rd at Budwin Ln* 50 Telegraph Canyon Rd at Paseo Del Rey* 51 I-15 at Rancho Peñasquitos Blvd 53 Carmel Mountain Rd at Paseo Cardiel*

42 I-8 at Lake Jennings Park Rd

Carmel Mountain Rd at Stoney Creek Rd* Bancroft Dr at Grossmont Blvd Severin Dr at Bancroft Dr 61) Severin Dr at Murray Dr 62 Encinitas Blvd at Calle Magdelena* 63 SR 67 at Day St 64 East Valley Pkwy at Citrus Ave

65 I-15 at Rancho Bernardo Rd 15 69 SR 78 at Barham Dr* 89 Mission Gorge Rd at Big Rock Dr 71 Sweetwater Springs Blvd at Austin Dr North Magnolia Ave at Alexander Way* 22

73 Mission Ave at Frontier Dr 75 SR 67 at Dye Rd* 20 76 I-15 at Scripps Poway Pkwy 50 SR 67 at Poway Rd 102 I-805 at Children's Way

Caliente Ave 235

81 Westfield North County Shopping Center** *Park & Ride parking Monday-Friday, 5:30 a.m. - 6 p.m. only **Park & Ride parking Monday-Friday only







Information on this map is accurate as of May 2016. HPark & Ride lot locations and amenities change periodically. Visit Caltrans at dot.ca.gov/dist11 to find the most up-to-date Park & Ride lot information.





transit



Taking public transportation helps you beat traffic, save money on gas, and ease the stress of your daily commute. Park at a transit station or Park & Ride lot and get on board the bus, $\it Rapid$, Trolley, COASTER, or SPRINTER. Your transit ride is even easier with Compass Card — the smart card for transit passes. Get your Compass Card at Albertsons and select Vons stores in San Diego County or visit 511sd.com/compass for more information.







secure bike parking



 $\ensuremath{\mathsf{GO}}$ by BIKE to close the gaps in your commute. Secure bike parking facilities are available throughout the region to make your trip a little easier. They keep your bike safe while you take transit or share a ride to work. To find out which Park & Ride lots have bike parking, check the list on this man. There is no fee to use hike parking facilities — just a small, refundable deposit. To sign up for bike parking or get more information on bike commuting, visit 511sd.com/iCommute.

TripPlanner



Find the best way to get where you need to go by comparing multiple transportation choices in one place. Just enter your starting point and destination in TripPlanner and click "Let's Go!" It's that easy. Trip Planner compares carpool, vanpool, transit, walk, and bike options, while calculating time, cost, calories burned, and emissions estimates.







BRIEFING BOOK









Appendix B.

Coast Guard Mobility Report Card

	Mobility Report Card U.S. Coast Guard Station						
Mobility Options		Supportive Programs/Infrastructure			Related Infrastructure Project Types		
		On Base	City of San Diego	· "			
ڮؙؙؙؙؙؙؙؙؙؙ۫	Walking/Biking	• Walkable	Class I multiuse path on North Harbor Dr. No westbound bike facilities on Laurel Street or North Harbor Dr. Mix of Class II and Class III bike facility	ikofo E	Active Transportation Local Roads		
			networks in Uptown/Downtown communities				
	Public Transit	No transit services on base	MTS Route 923 and 992		Transit Infrastructure		
	Microtransit	No current services	No current services		Local Roads		
	Carpool & Vanpool	• Vanpool subsidy with TIPS • SANDAG iCommute Vanpool Program • No existing High Occupancy Vehicle lanes on 5 and I-8			Freeway Network Parking		
	Carshare	No current programs	• Zipcar	P	Parking		
(i	On-Demand Rideshare	Waze Carpool Pilot Uber, Lyft	Waze Carpool Uber, Lyft		Local Roads Curbside Designation		
					Odrbside Designation		
前前	Bikeshare	• No current programs	• Lime, Discover Bike	Hoto	Active Transportation		
					Local Roads		
	Electric Bike & Scootershare	I NO CURRENT PROGRAMS	Electric bike: Lime, JUMP Electric scooter: Lime, Bird, Razor, Wheels, Wind	×of0	Active Transportation		
(#Jo)					Local Roads		
	Neighborhood Electric Vehicle (NEV)	Electric Vehicle • No current programs	Circuit, formerly known as FRED	Xofo	Active Transportation		
					Local Roads		
2	Other	Other • Limited parking on base	Limited street parking close to base Smart Growth Opportunity Areas: Midway -	P	Parking		
			Lantico parking on base	Pacific Highway and San Diego Peninsula in Point Loma		Transit Infrastructure	



BRIEFING BOOK



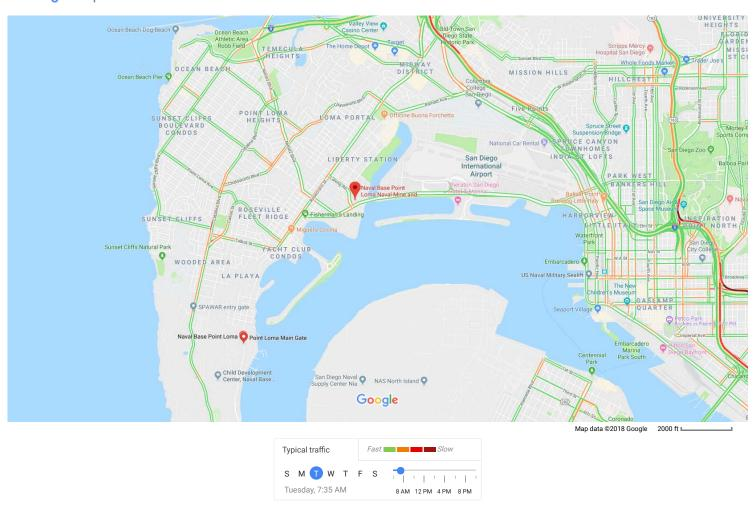








Google Maps



Google Maps

