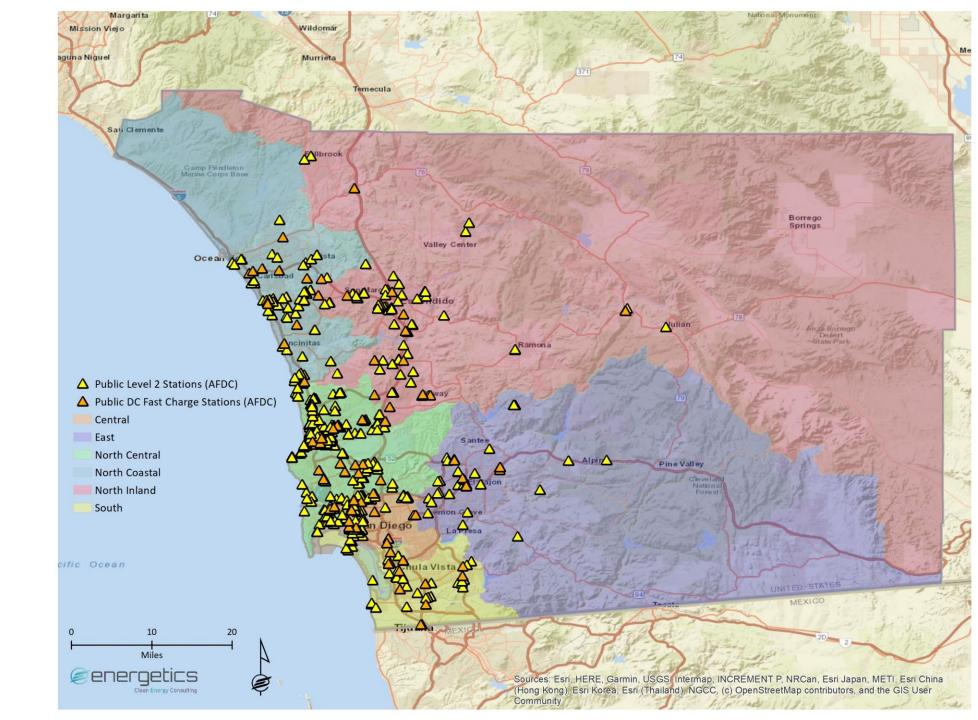
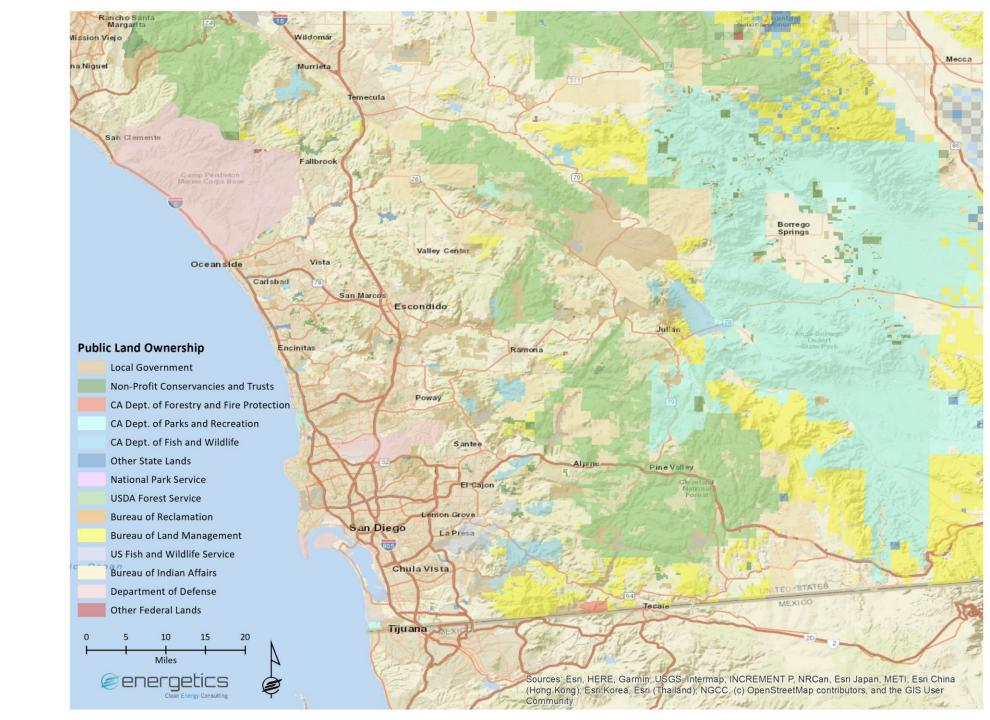
# Appendix A Equity Charging Map Series

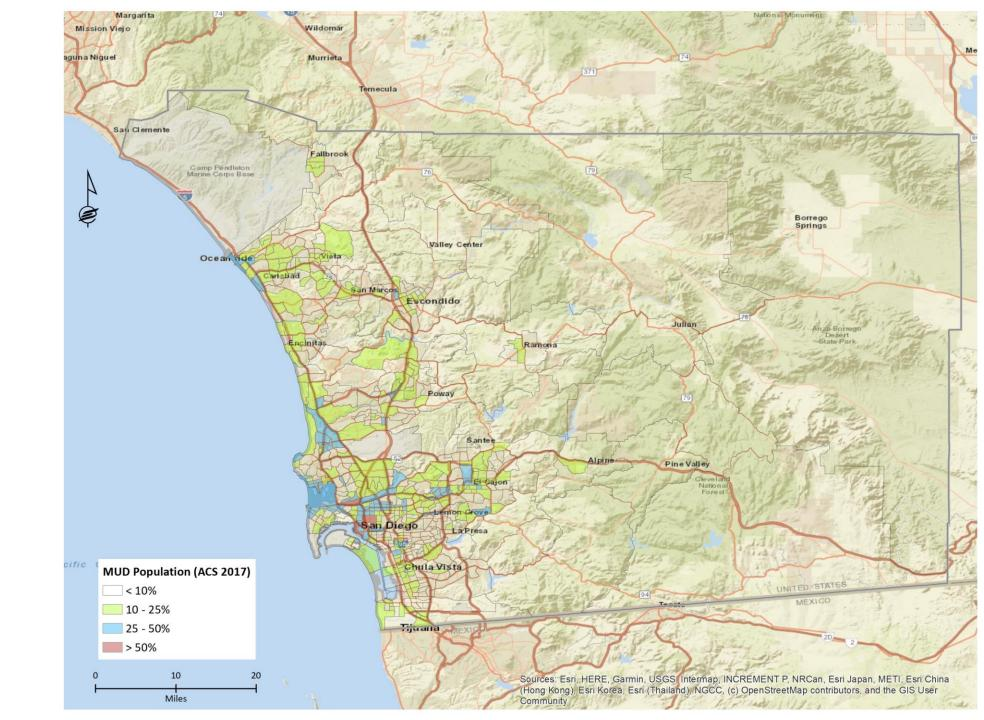
Public Level 2 and DC Fast Charge Stations (AFDC)

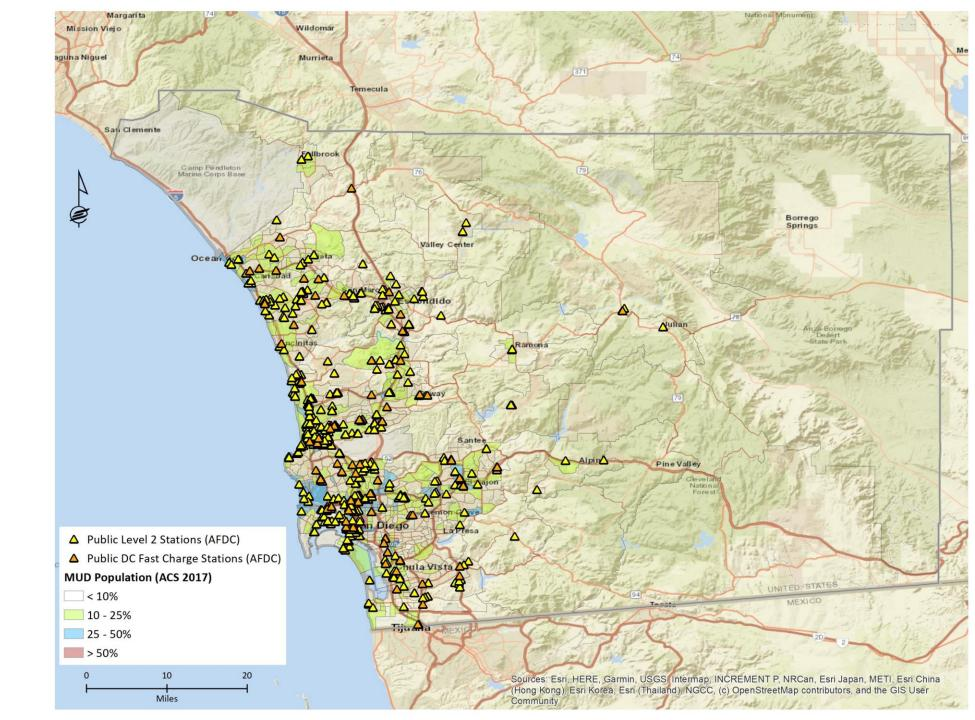


#### Public Land Ownership

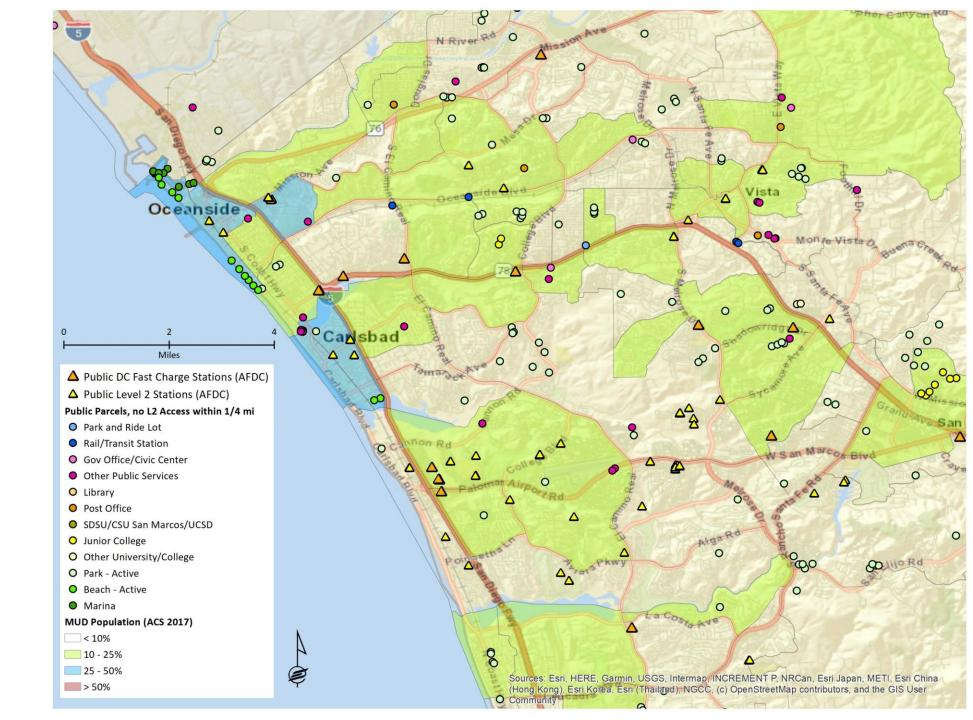


#### **MUD** Population

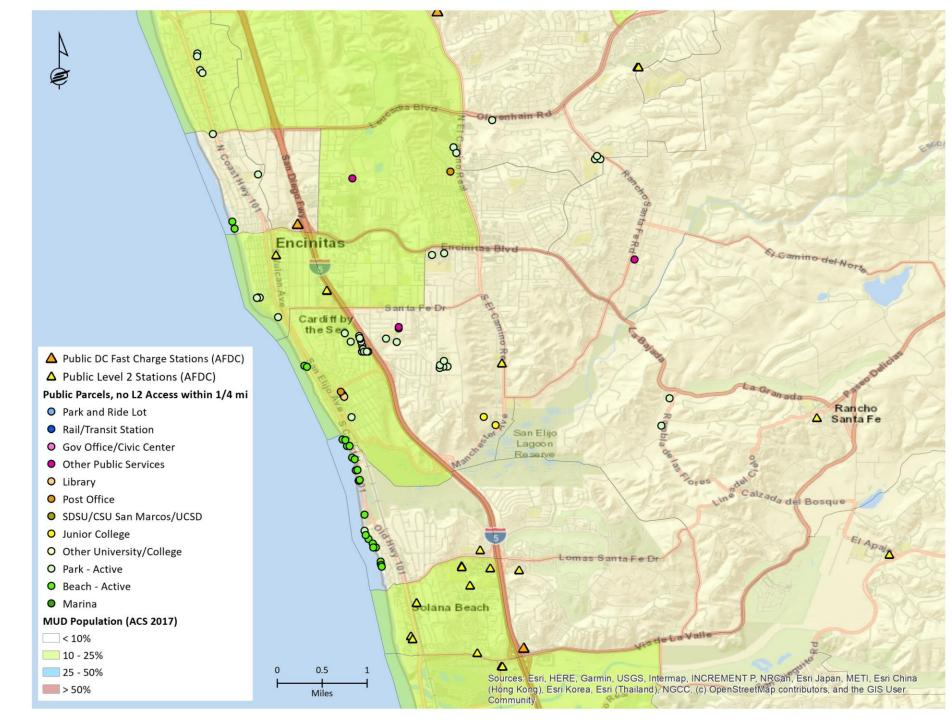




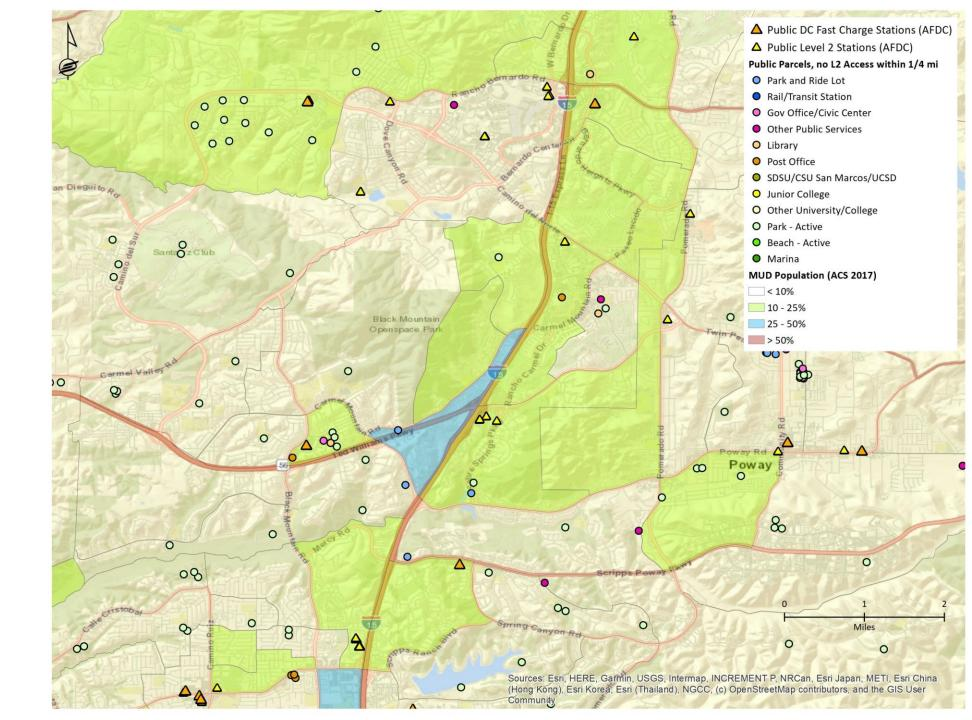
Carlsbad



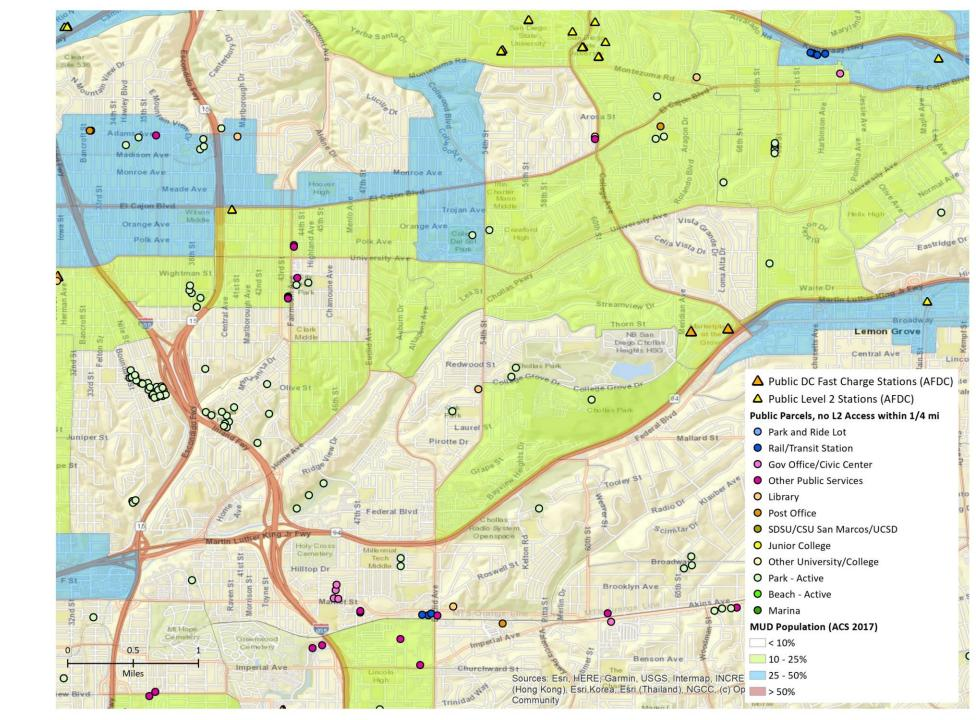
Encinitas/ Solana Beach



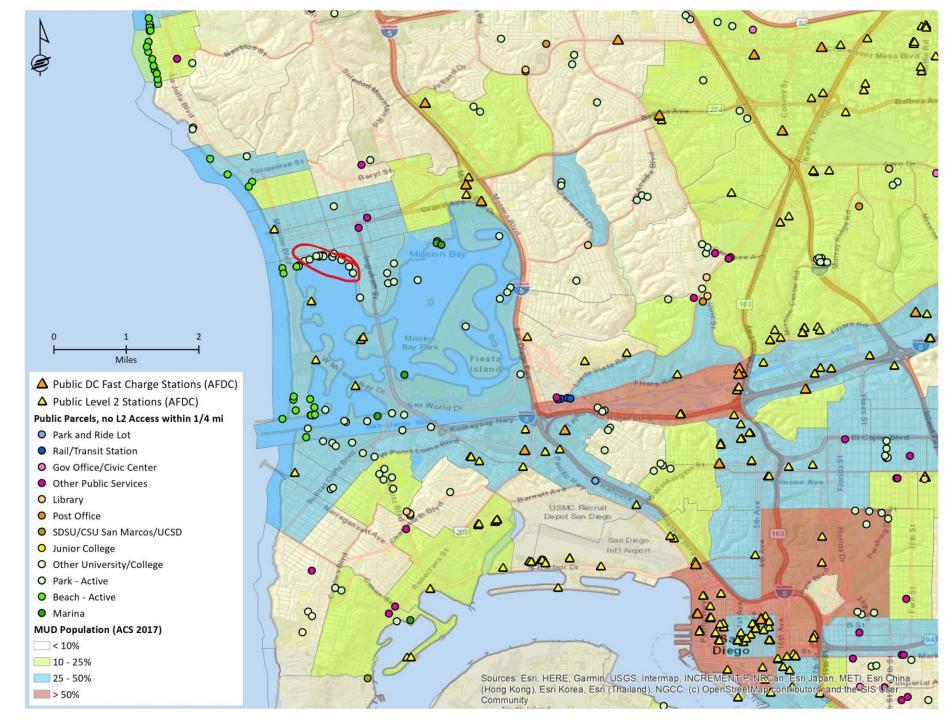
North Inland Interstate 15 / Highway 56



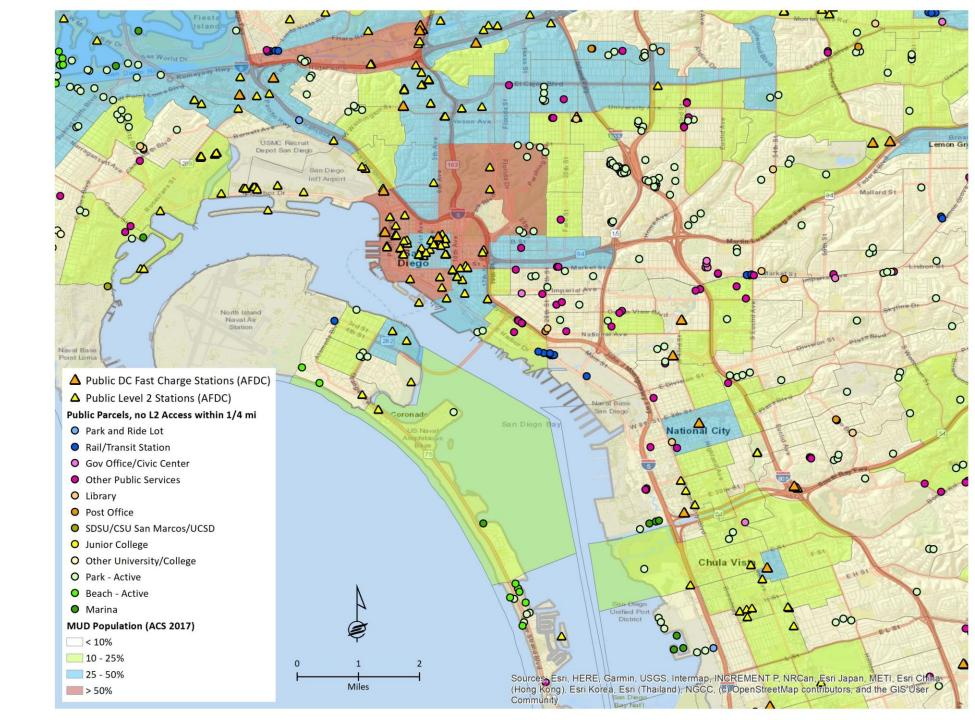
City Heights Lemon Grove La Mesa



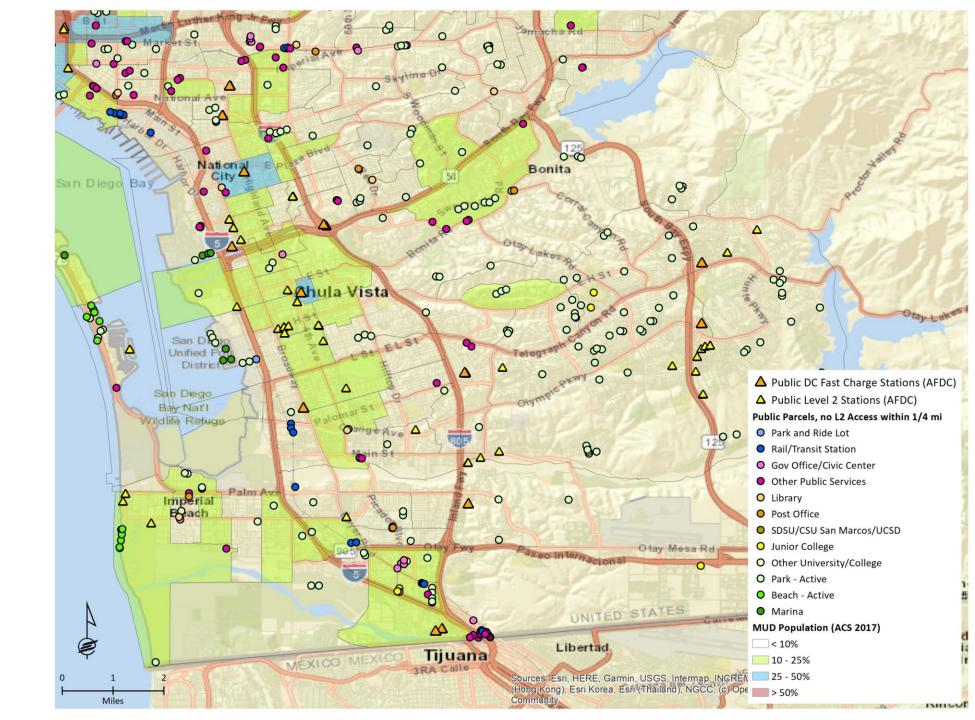
**Mission Bay- Centeral** 

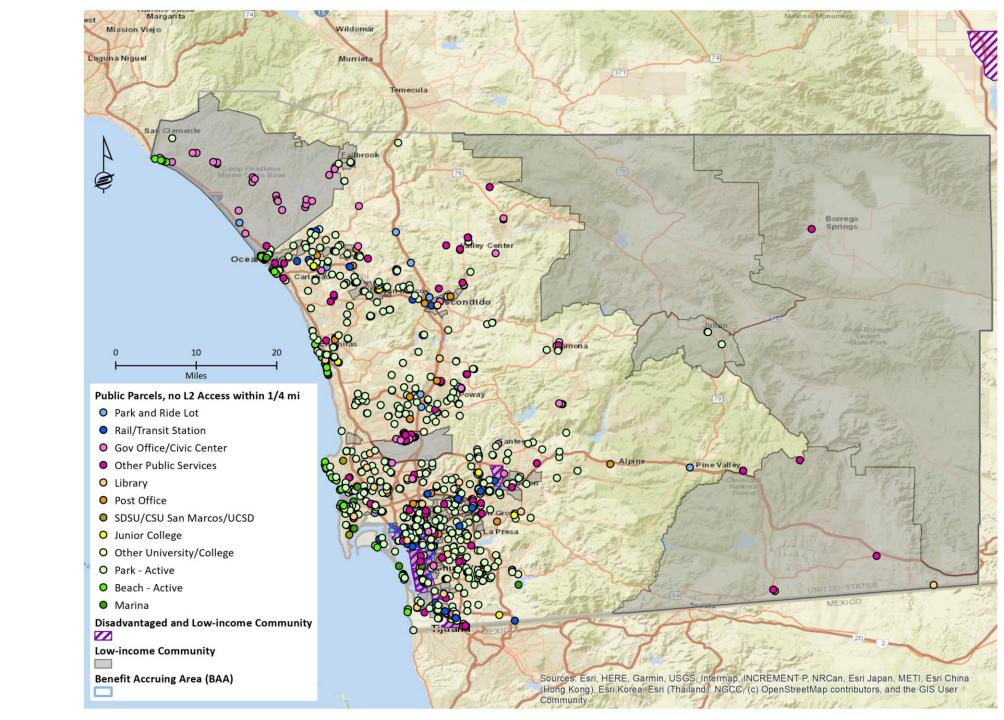


San Diego-South

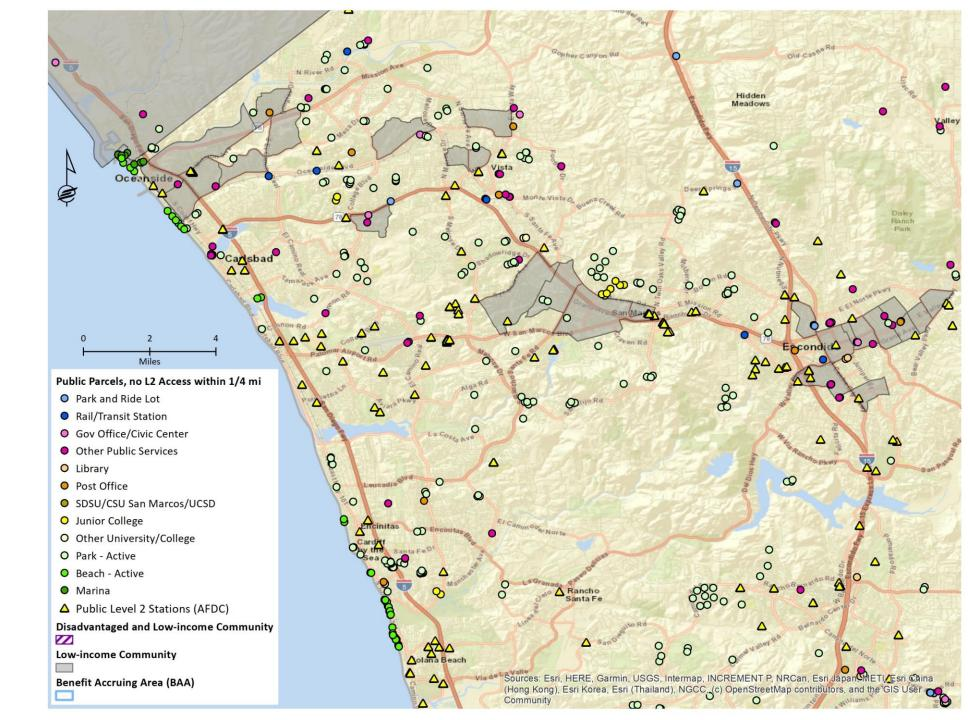


Chula Vista/ South Bay

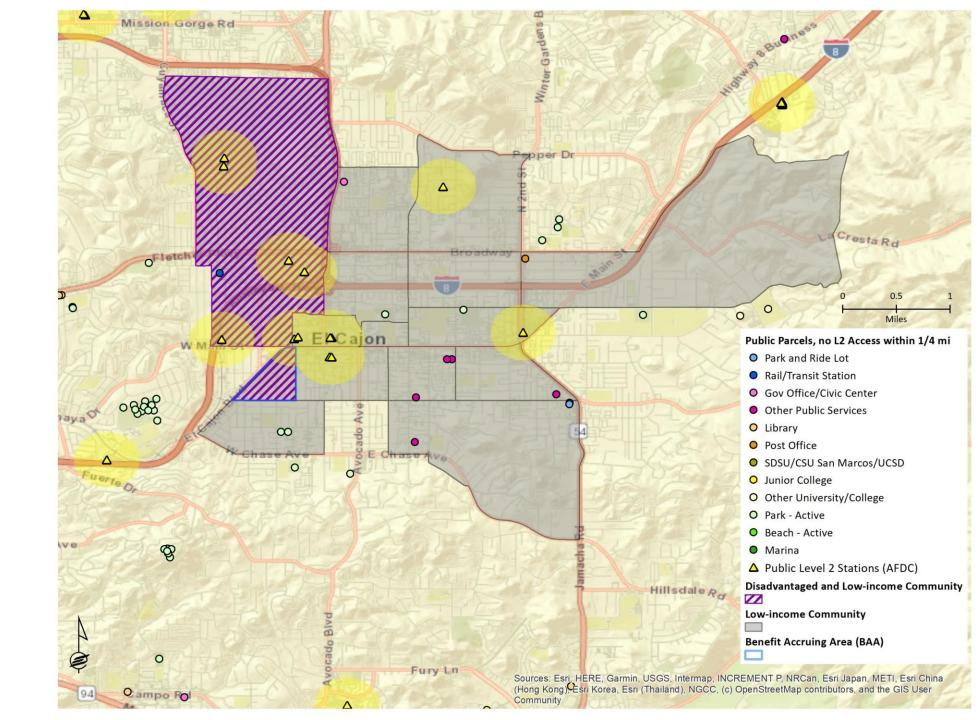




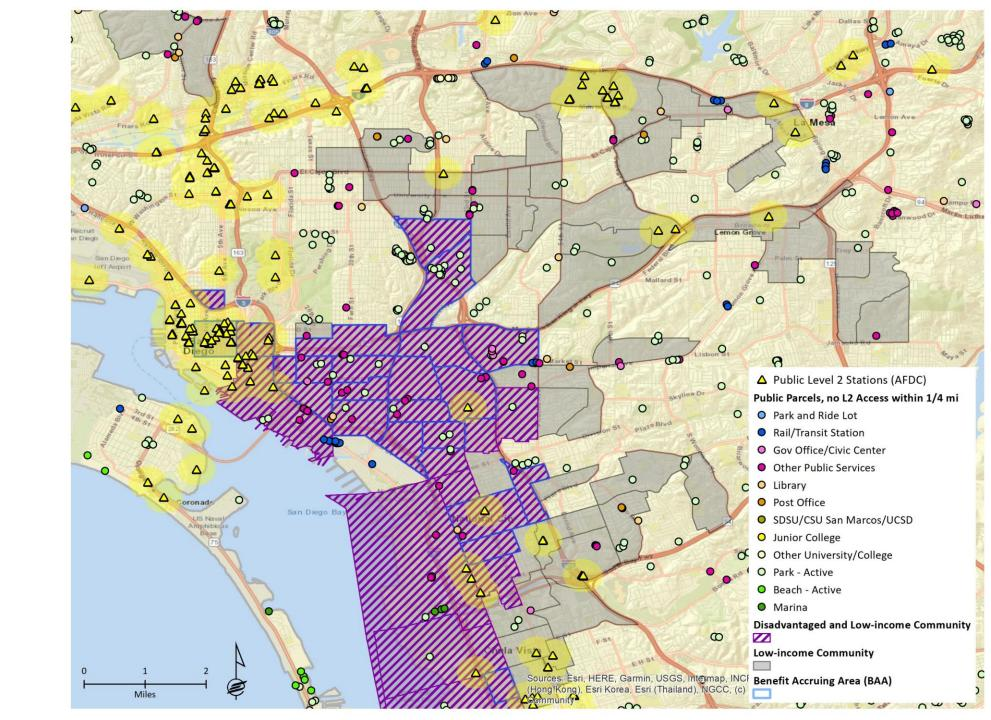
North Coastal



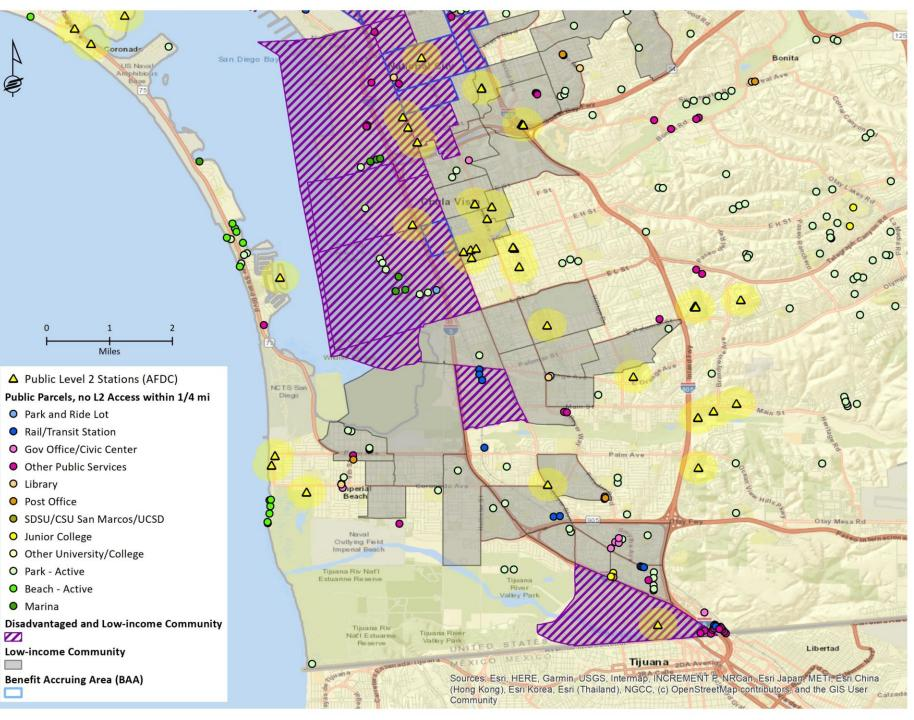
El Cajon

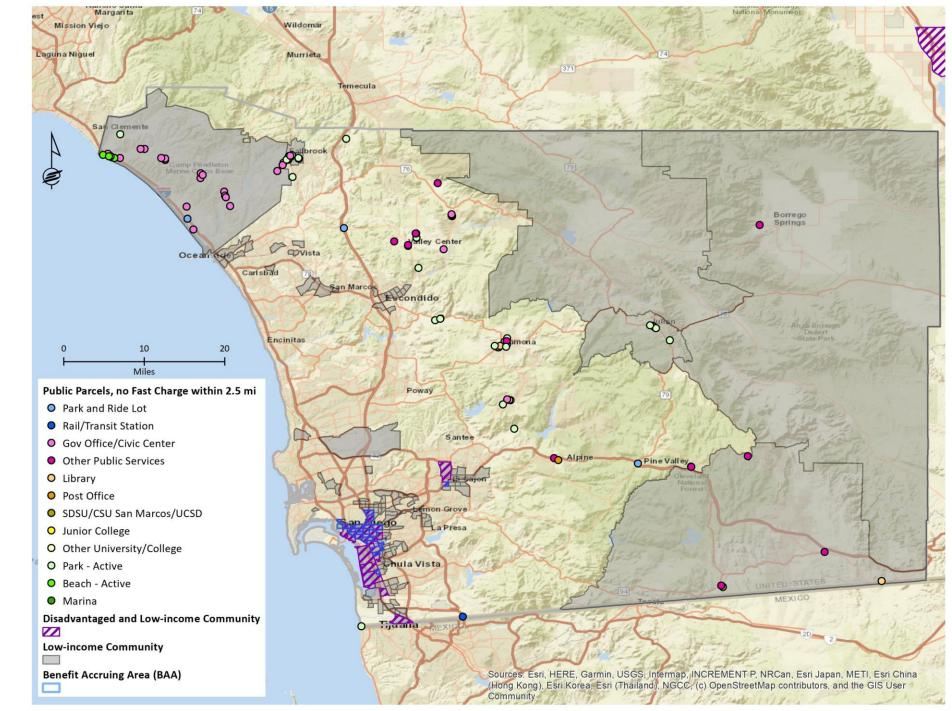


San Diego

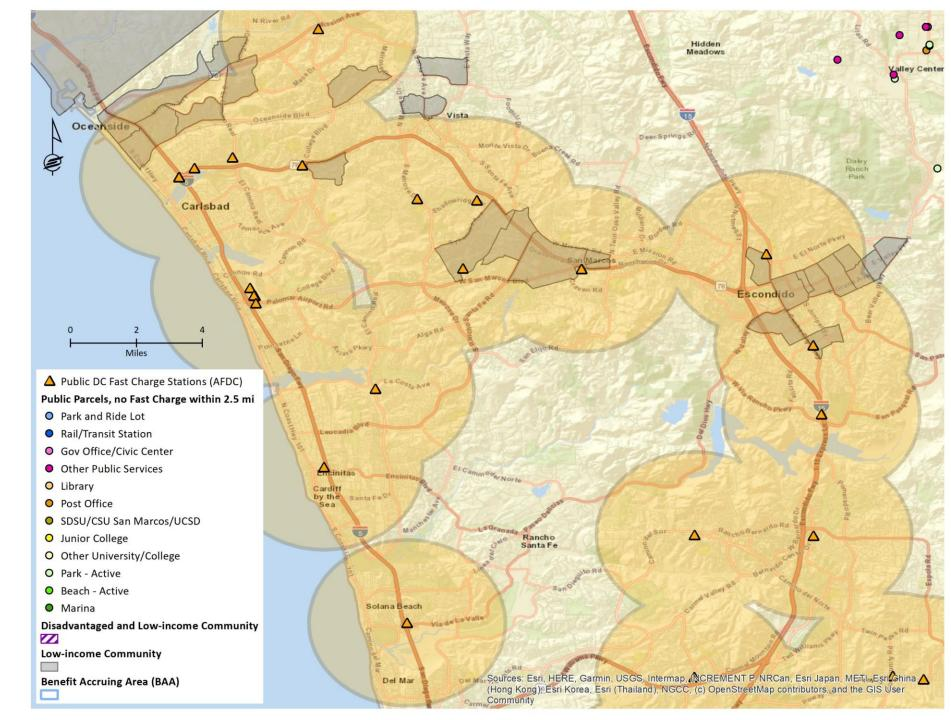


South

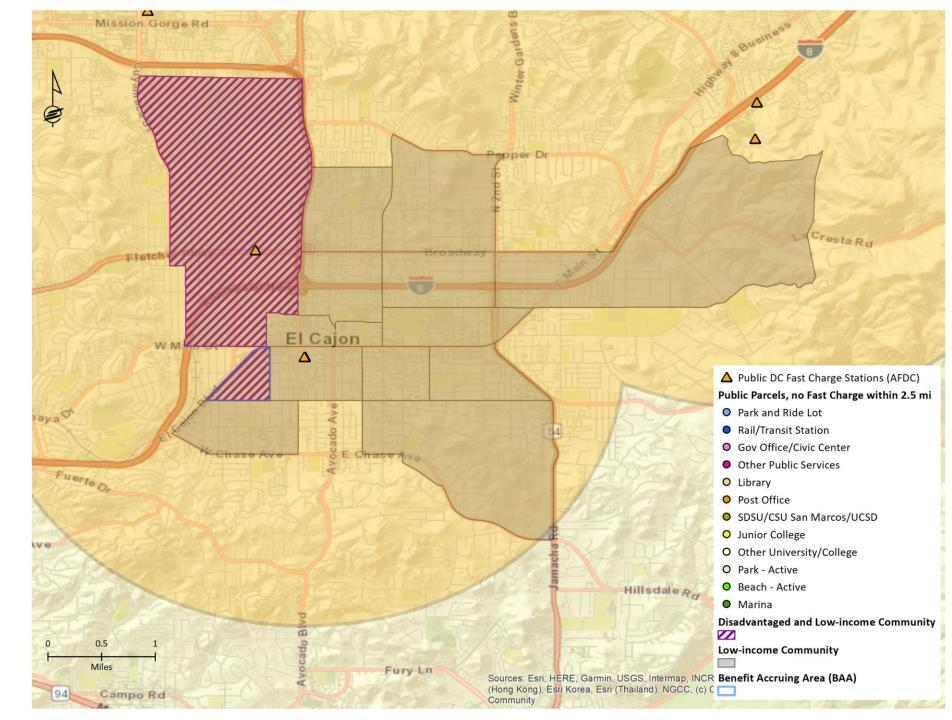




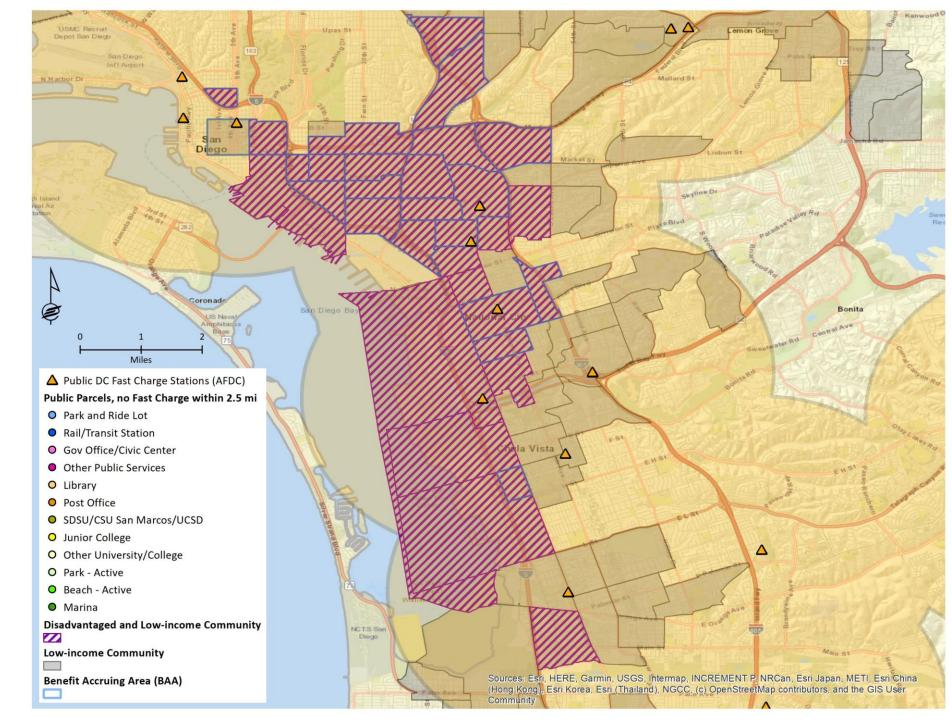
North Coastal



El Cajon



San Diego



Chula Vista

